Capital Projects

Introduction

The Capital Projects section of the budget incorporates the major projects in Ada County such as roadways, intersections, bridges, capital maintenance, and pedestrian/bicycle projects. ACHD plays a major role in the regional transportation system along with the Idaho Transportation Department (ITD), Valley Regional Transit (VRT), Ada County, and the cities of Boise, Eagle, Garden City, Kuna, Meridian, and Star. ACHD has jurisdiction over all public roads within these cities as well as Ada County itself, except for state and federal highways which are under ITD's jurisdiction.

Transportation in Idaho

ITD is Idaho's statewide Department of Transportation, an organization type which is common to all the United States. ITD's mission is: "Your Safety. Your Mobility. Your Economic Opportunity." The transportation department's mandate is to provide the people of Idaho with a transportation system that includes various means of travel. In Ada County they are responsible for interstate I-84 and I-184, all interstate overpasses and interchanges, and state highways (SH-16, SH-21, SH-30, SH-69, SH-20/26, SH-44 and SH-55).(www.itd.idaho.gov)

Statewide Transportation Improvement Plan

ITD produces a planning document called the State Transportation Improvement Plan (STIP) to provide a fiscally sound five-year capital improvement plan for the state's surface transportation program. The STIP is updated annually and follows a planning cycle to ensure that projects are identified, selected and prioritized accordingly. This document requires collaboration with elected officials, Idaho Metropolitan Planning Organizations (MPO), and other stakeholders. The STIP must also be approved by the Federal Highway Administration (FHWA), the Federal Transit Administration (FTA), and the Environmental Protection Agency. ACHD projects funded through the Federal Government are included in the STIP, as ITD is the overseeing authority for ACHD's federally funded projects. (www.itd.idaho.gov/planning/stip)

The MPO is an association of local agencies that coordinate transportation planning and development activities within a metropolitan area. Establishment of an MPO is required by federal law in urban areas with populations more than 50,000 for them to use federal transportation funding. MPOs are designed to ensure coordination and cooperation among the various jurisdictions that oversee transportation within the urban areas. The MPO also tracks air quality conformity in major cities per federal government regulations.

The Community Planning Association of Southwest Idaho (COMPASS) is the MPO for Ada and Canyon Counties. Most local governments in Ada and Canyon County have at least one seat on the COMPASS Board, which develops and approves regional long-range plans such as Communities in Motion (CIM). (www.compassidaho.org)

Transportation Improvement Plan

Like ITD's STIP, COMPASS produces a mid-range (5 year) Transportation Improvement Plan (TIP), which programs transportation projects consistent with federal regulations and area policies and strategies. The TIP lists all projects for which federal funds are anticipated, along with non-federally funded projects that are regionally significant. The TIP represents the transportation

improvement priorities of the region and is required by federal law. (www.compassidaho.org/prodserv/transimprovement)

Communities in Motion (CIM)

"Communities in Motion" is the regional long-range transportation and land use plan for Ada and Canyon Counties. It also considers regional transportation corridors in Boise, Elmore, Gem and Payette Counties. The plan presents a vision and goals for transportation and land use within a context of other topics important to the sustainability of the region. CIM promotes a future transportation system that supports the type of community we want, identifies funding needs, and protects developing corridors. In addition, the federal government requires that COMPASS prepare the regional long-range plan to enable federal funding for roads, transit and pathways in our region. (www.communitiesinmotion.org)

ACHD Capital Improvement Plan (CIP)

Using the Regional Travel Demand Model, ACHD develops the Capital Improvements Plan (CIP), which is a long-range (20-years) transportation plan identifying existing transportation facilities and any existing deficiencies. The CIP also identifies future network deficiencies, classifying different types of roadways on arterial roads and intersections of arterial roads that are eligible for impact fees. The CIP is mandated by Idaho Code and must be updated for ACHD to collect impact fees from developers.

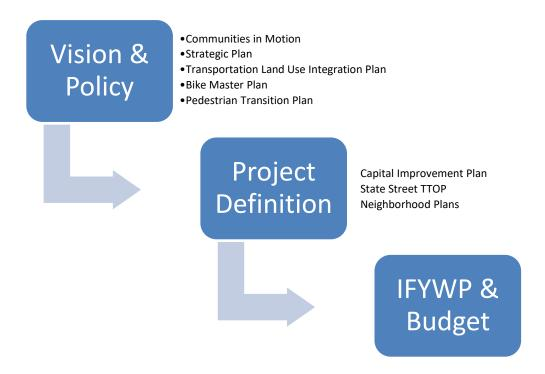
ACHD currently has five different roadway classes: interstate, principal arterial, minor arterial, collector, and local roads. The functional classification of roadways provides the basis for calculating capacity and generally estimating the future level of service of the various roads and highways within Ada County. The only roadway classifications included in the CIP are principal arterial and minor arterial. It is ACHD's practice, through programming in the annual budget and Integrated Five Year Work Plan (IFYWP), to fund needed improvements to cure existing deficiencies with revenues other than traffic impact fees.

(www.achdidaho.org/Departments/ROWDS/ImpactFees.aspx)

ACHD Federally Funded Projects and ITD Reimbursements

For ACHD's federally funded projects the Design and Right-of-Way phases of the projects are paid for by ACHD and ACHD is reimbursed by the Idaho Transportation Department (ITD). Funds for these phases are included in ACHD's budget. For Construction, ACHD provides local match funding to ITD and then ITD bids and awards the construction contracts. The construction is funded by ITD using ACHD-designated federal funds. Federal aid construction funds are not included in ACHD's budget. These federally funded projects enhance our network system and improve roadways.

Capital Projects Planning Flowchart



ACHD Integrated Five-Year Work Plan (IFYWP)

The growing needs of Ada County necessitate carefully planned short and long-range strategies to effectively allocate the funding provided by Ada County taxpayers. While the IFYWP might be considered the mid-range piece of such planning efforts, the first two years of the Plan reflect exactly what has been approved in the current Budget. The IFYWP is developed through application of prioritization processes and with input from the six cities, Ada County government, citizens and neighborhood associations, ACHD's Budget Committee and Executive Team, and other planning agency documents (STIP, neighborhood and sub area plans, CIM, etc.). Many of these agencies appoint a citizen-led transportation task force that recommends a prioritized list of projects to the city council or county commission. Each city council or commission endorses the request list. A similar list is prepared by each school district for community program projects. Input is also received throughout the year as ACHD's staff attends public and neighborhood association meetings.

The capital portion of the IFYWP is composed of nine program categories: Roads, Intersections, Bridges, Traffic Safety and Operations, Maintenance, Development, Cooperative Programs, Community Programs, and Environmental Programs. About half of the annual capital expenditures (including federal aid) in the IFYWP go to the Roadway and Intersection programs, which are primarily about capacity expansion. The Capital Prioritization is used to program most of these expenditures. About 16 percent of the annual capital expenditures in the IFYWP go to Community Programs. The Community Programs Prioritization is used to program these expenditures.

The integrated nature of this planning document allows citizens to see how the efforts of the District fit together, both with ACHD staff endeavors and contracted construction projects. ACHD also completes an analysis to estimate project costs and scheduling of project phases to assure

appropriate allocation of anticipated revenues.

Priority

ACHD uses a benefit/cost-based prioritization system for ranking road and intersection projects. This allows for previously separate prioritization lists for roads and intersections to be combined, and for some level of comparison between road and intersection projects. It also allows for an objective assessment of projects across the county. While much of the prioritization is driven by capacity and congestion considerations, safety and accident reduction play a significant role. Other factors such as city input and the inclusion of projects in regional plans are also factored in. Many of the projects that rank high include provisions for sidewalks, bike lanes, and enhanced pedestrian crossings where none currently exist along heavily trafficked arterials. ACHD uses a point-based prioritization system for ranking community program projects, with 65 points possible based on technical criteria and 35 points possible based on other programming criteria.

ACHD's Capital Projects Budget

The Capital Projects budget is derived from projects listed in the first two years of the current IFYWP or projects finishing from the previous budget year. Project prioritization, commitments to other entities, timeline with other projects, and impact on the roadway system are taken into consideration when finalizing the listing.

Capital Budget Organization

The Capital Project budget is organized into sub-categories with each focusing on an aspect of the ACHD system. Below is a listing of the programs and how they are organized.

- Roadways These projects include widening or rebuilding of arterial or collector roadways.
- Intersections Includes roundabouts, new, rebuild, and/or signalization intersection projects.
- Bridges Includes new, major and/or minor bridge rehabilitation, replacement and guardrails.
- Traffic Includes projects aimed at signal upgrades, and intelligent traffic systems (ITS).
- Maintenance Includes overlays, reclaiming projects or other capital maintenance.
- Development This includes the annual allocation to the Corridor Preservation program which allows ACHD to purchase right-of-way from new development on identified roadways prior to the year identified in the IFYWP or CIP.
- Cooperative Provides an annual allocation for developer projects that result from cooperative agreements between ACHD and other entities.
- Community Programs Includes curb, gutter, pedestrian, school safety, neighborhood, bikeway or traffic calming projects not associated with a roadway widening project.
- Stormwater Projects Includes stormwater specific projects identified by ACHD technical staff.

Project Budget Phases

The Capital Project budget is also categorized by major cost elements of a project. Listed below are the project budget categories. The principal time-phases are design, right-of-way and construction.

- Concept This is the first step in the design of a project. It typically includes a traffic study to determine lane configurations, a drainage study for stormwater runoff on roadways and a public involvement process for community input on configuration. Often this phase is incorporated in Professional services (Design) cost element and is not separated.
- Design (categorized as professional services) This is a large phase where project design and cost estimates are completed. Updates to the cost estimate are made up to the point where the project is put out to bid.
- Right of Way Acquisition ACHD obtains the necessary land/space required to complete a project. This includes temporary easements, permanent easements, donated property, and partial and full fee purchases of property.
- Construction This phase includes the cost of materials and actual construction of a project whether it is done by ACHD or a private contractor.
- Construction Engineering Professional engineers contracted to inspect construction sites to assure regulations are being followed, correct material usage and the site safety.
- Utilities Coordination with utility companies before, during, and after a project. Utilities may include power, phone, cable, water and gas.
- Traffic Materials Materials associated with light poles, traffic signals and signage.

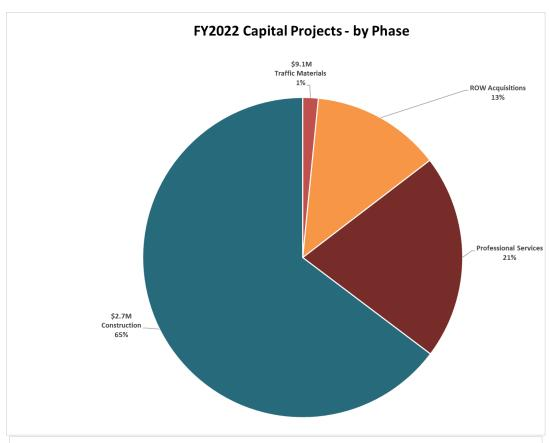
Capital Budget Distribution

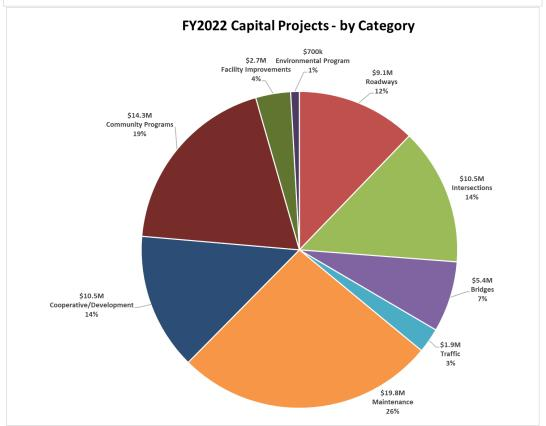
This chart shows the Capital Projects budget by account and by category.

	FY2020	FY2021	FY2022	FY2023
	Actuals	Adj Budget	Budget	Budget
Capital Projects				
Traffic Materials	3,905,654	1,795,500	1,175,000	607,100
Concept Design	22,757	197,000	1,095,000	805,000
Title Search	73,285	107,500	81,500	81,000
Appraisals	339,062	179,500	735,000	174,000
ROW Acquisitions	5,920,326	8,855,000	8,954,000	15,567,000
Survey	49,961	160,000	316,000	98,000
Professional Services	4,572,588	8,677,000	14,074,700	6,796,000
Legal Fees	1,794,670	82,500	-	-
Construction Engineering	720,378	1,054,000	912,000	984,000
Utilities	769,238	709,500	309,000	73,000
Construction	39,973,854	45,309,700	47,257,000	34,397,100
Land		5,638,000		
Total Capital Projects	58,141,772	72,765,200	74,909,200	59,582,200
<u>Total Expenses</u>	112,679,746	130,945,226	147,969,200	138,067,000
Total w/Commuteride	114,990,280	133,738,126	150,613,900	140,765,700
			<u> </u>	
Difference		14,322,174	0	0
Capital Projects				
Roadways	21,193,920	16,113,000	9,150,000	14,595,500
Concept Design	-	197,000	1,095,000	805,000
Intersections	10,946,379	15,116,500	10,486,000	9,161,000
Bridges	4,365,502	8,211,000	5,415,500	3,427,500
Traffic	2,659,994	1,238,500	1,897,000	697,100
Maintenance	8,675,553	11,921,200	19,803,000	10,336,100
Cooperative/Development	2,279,797	5,492,500	10,456,000	6,706,000
Community Programs	7,291,815	8,633,500	13,269,500	7,369,000
Facility Improvements	425,418	5,638,000	2,673,200	6,385,000
Environmental Program	303,395	204,000	664,000	100,000
Total Capital Projects	58,141,772	72,765,200	74,909,200	59,582,200

Budget Highlights

The FY2022 Capital Budget shows the district's increased focus on Designing projects. Major Projects that are programmed for Construction in FY2022 are: Ten Mile Rd, Victory Rd / Overland Rd, and Ten Mile Rd and Victory Intersection, the completion of Gowen Rd Bridge #2110 w/o I-84, Kootenai Traffic Calming project.





Key Projects

The Capital Projects section provides a detailed listing of each Capital Project planned for the next two years. Issues may arise during the current fiscal year that will either delay or cancel a project, such as a utility issue, funding issue, or project timeline. Listed below are some of the key projects that are driving this year's budget.

- **Gowen Rd Bridge #2110:** Complete the replacement bridge #2110 over the UPRR tracks as part of ACHD's Bridge Maintenance Program.
- Ten Mile Rd/Victory Rd: Intersection improvement project which includes constructing a dual-lane roundabout as per the adopted 2020 Capital Improvement Plan (CIP). Project includes enhanced pedestrian/bike facilities and intersection lighting.
- Ten Mile Rd, Victory Rd / Overland Rd: Corridor improvement project which includes widening to five (5) lanes and constructing enhanced pedestrian and bike facilities on both sides of the roadway as per the adopted Bike Master Plan and the 2020 Capital Improvement Plan (CIP).
- **Community Projects:** Approximately \$13.1 million of the capital budget, is set aside for several projects providing safe routes to school, bike lane additions and neighborhood enhancements. These are the kinds of projects voters approved with the Vehicle Registration Fee in 2008, and the District continues to deliver on this important commitment.